Public Hearing #4



December 14, 2023

Background

Direction to Transition to Five Districts

On June 22, 2023, the City Council unanimously directed staff to take the necessary steps to transition to five single-member districts prior to the November 2024 Election.

Public Education & Outreach Plan

On August 24, 2023, the City Council unanimously adopted the Redistricting Public Education and Outreach Plan



Workshops and Public Hearings

Meeting Videos, Staff Reports, Presentations, & Public Comments are posted to the redistricting website.



September 6, at 6 p.m., Community Workshop #1 (Held at City Hall & via Zoom)

2

September 14 & 28, at 4:30 p.m., Public Hearings #1 and #2 (Held in Council Chambers & via Zoom)


October 4 & 16, at 5 p.m., (Held via Zoom)

For the full schedule, visit: https://redistrictpd.org/

November 16, at 4:30 p.m., Public Hearing #3 (Held in Council Chambers & via Zoom)



November 29, December 6, at 6 p.m., Community Workshops #2 & #3 (Held at iHub and City Hall)



October 4 & 16, at 5 p.m., Map Drawing Workshops #1 and #2

Purpose of this Public Hearing

- To hear from the community and City Council on any desired modifications to Focus Map 109 and the sequence of elections.
- The City Council may discuss, consider, and act on one or more district map(s), including modifications of district boundaries, sequencing of elections, and such matters as may be related to the formation of City Council districts.

District Map Drawing Criteria

1. Federal Laws

Equal Population

Federal Voting Rights Act

No Racial Gerrymandering

2. California Criteria (in priority order):

1. Geographically contiguous

2. Minimize division of neighborhoods and "communities of interest" (Socioeconomic geographic areas that should be kept together)

3. Easily identifiable boundaries

4. Compact (Do not bypass one group of people to get to a more distant group of people)

Prohibited: "Shall not favor or discriminate against an <u>incumbent, political candidate,</u> <u>or political party</u>."*

3. Other Traditional Redistricting Principles

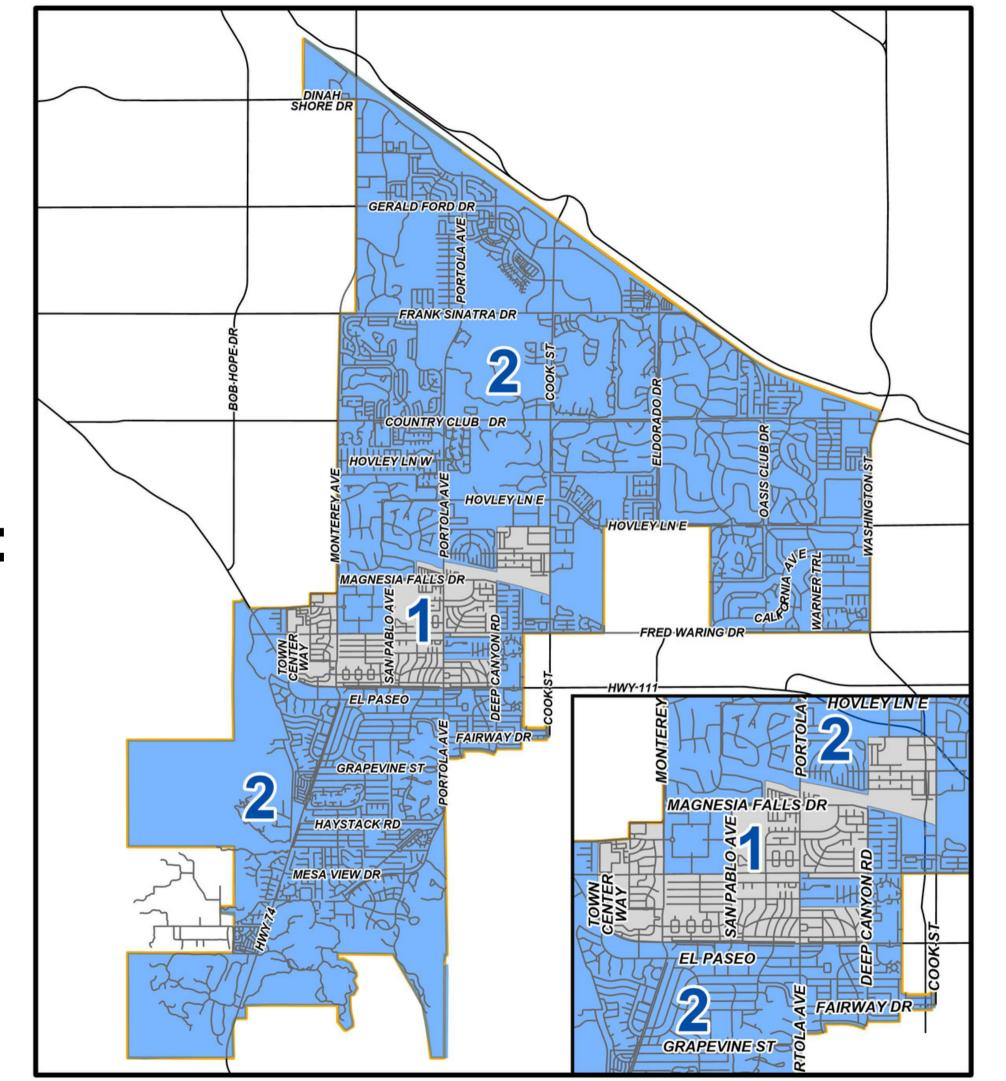
* Respect voters' choice / avoid unnecessary pairing of incumbents

Future Population Growth

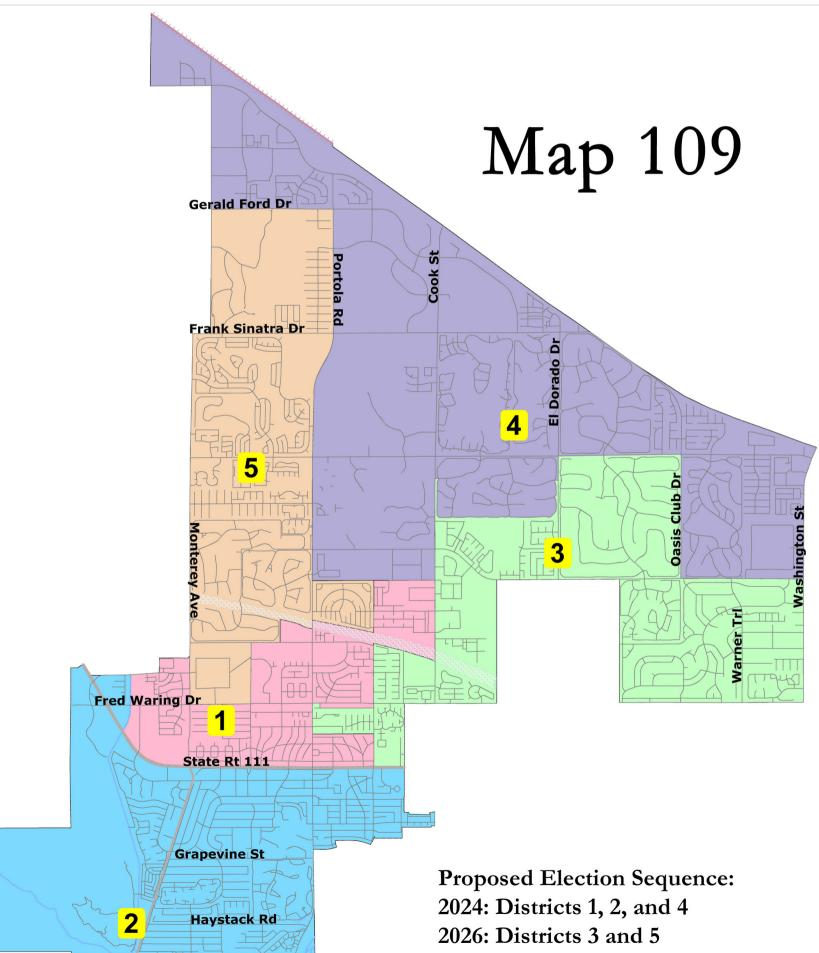
* Change made pursuant to AB 764, effective January 1, 2024

Source: NDC

Existing Two-District Map



Focus Map 109



Future Population Growth

Pan	Map ID	Project Name	Case No.	Residential Type Status	Unit Count Population	10 mar
		Urban Crossings Sage Palm Villas	PP/CUP22-0002 PP14-170/TT 36351 PP23-0003/TPM38366	Multi-family Approved Single-family Under Construction Multi-family Approved	241 510.92	
	D E	Millernium Apartments Vitalia Apartments	PP21-0009 PP/CUP21-0004 PP21-0008/TTM 38033/CZ21-0001	Multi-family Under Construction Multi-family Under Construction	1 330 699.6 1 269 570.28	
Edom	G H	Santa Barbara Condominiums Montage University Park Lennar	GPA/PP/EA21-0001 / TTM 37993 PP 06-05/MISC21-0019/TTM 36342	Single-family Approved Single-family Under Construction Single-family Under Construction	196 415.52	
	K III	Gerald Ford Apartments rank Sinatra Drive/Portola Avenue Apartmen Dolce	PP22-0004 PP/CUP/EA22-0006 MISC21-0025/TTM31071	Multi-family Under Construction Multi-family Approved Single-family Under Construction	394 835.28	
		Refuge Specific Plan University Park Apartments University Park Phase Four	SP22-0001/TTM38434 PP18-0005/TTM 37506 PP18-0005/TTM 37506	Single-family Approved Multi-family Approved	700 1484 336 712.32 183 387.96	
	P	University Park Phase Two University Park Phase One	PP18-0005/TTM 37506 PP18-0005/TTM 37506	Single-family Under Construction Single-family Under Construction	n 169 358.28 n 236 500.32	D
8- C-		University Park Phase Three Monterey Ridge Desert Surf Villas	PP18-0005/TTM 37506 CZ 05-03/PP 05-02/TTM 34179 SP18-0002/PP21-0002/TTM22-0001	Single-family Approved Multi-family Approved Single-family Approved	145 307.4 227 481.24 83 175.96	
-		Bravo Gardens Villa Portofino Palm Desert Country Club Condos - Site A	PP/CUP 16-394 PP 13-279 PP/CUP/EA/CZ 16-280	Multi-family Approved Single-family Under Construction Single-family Under Construction		
E	R - 227 A - 176	Paim Desert Country Club Condos - Site B Paim Desert Country Club Condos - Site C Merte Setf-Help Lots A	PP/CUP/EA/CZ 16-280 PP/CUP/EA/CZ 16-280 TR 30795	Single-family Approved Single-family Approved Single-family Under Construction	18 38.16	
8	B-111	Merle Self-Help Lots B	TR 30795 Total Units Population (2.12 persons per unit)	Single-family Under Construction		
EV A	K-159	Projected	Population (2.12 persons per unit)	1313	3,00	
Monterey	Geral E-17-62 P- Q-D	_330 Cla	ssic Club	Se Isal	and the second second	
Ĕ	²⁶⁹ G-63 236 145		olf Course		St	
人的見	L- O-169	Gerald Ford Dy	All A	S. C. Mai	Washington St	
P	700 N- H			Breed W	「	
		I-15		for all	E	
		Frank Sinatra Dr	THE REAL POINT	1 1 1 2 m	511	
	Frank Sinatra Dr J - 394	Frank Sinatra Or			S	
	Par 180			nam.		
	Desert Willow	Desert Falls	Palm Valley	SA RO	TTESSI	
	S-83	Country Club	Country Club	10		
					Varner [
G G G	Country Club Dr	3	Country Club Dr			
	U-30					
		The Lakes Country Club				
			Indian Ric Country C			
erey						
out of	T- 388	Hovley Ln G			S II S	
Country	CI CY	Hovley L	nE	42nd		
		500	Tel a	Palm Dese	ant E	
	Wolfewater River Y-9Z	Cour	scana htry Club	Country		
	With the second se	town				
Y AV		E PROP		RV=32 X = 18		
C. C.			and the second second	Nou W? 19b	and the second	
	Palm Desert Fre	d Waring Dr Fred V	Varing Dr	Fred Waring D		
1.414 是是			India	n Wells		
Contract manual 2011, UNV and Universe, Ch.	a é tam Dianet, Gaurta é Mandain, Caltarna Mant tanta, Bar, 4018, Garrin, Santaippe, Gaurtadoupa, Arc, 4076/468, U	60, bren of Land Nandalment, 846, 645, 6554				



Residential Project Status - June 2023

Approved Units: 2,942 / Projected Pop. 6,237

Under Construction Units: 1,759 / Projected Pop. 3,729

VICINITY MAP

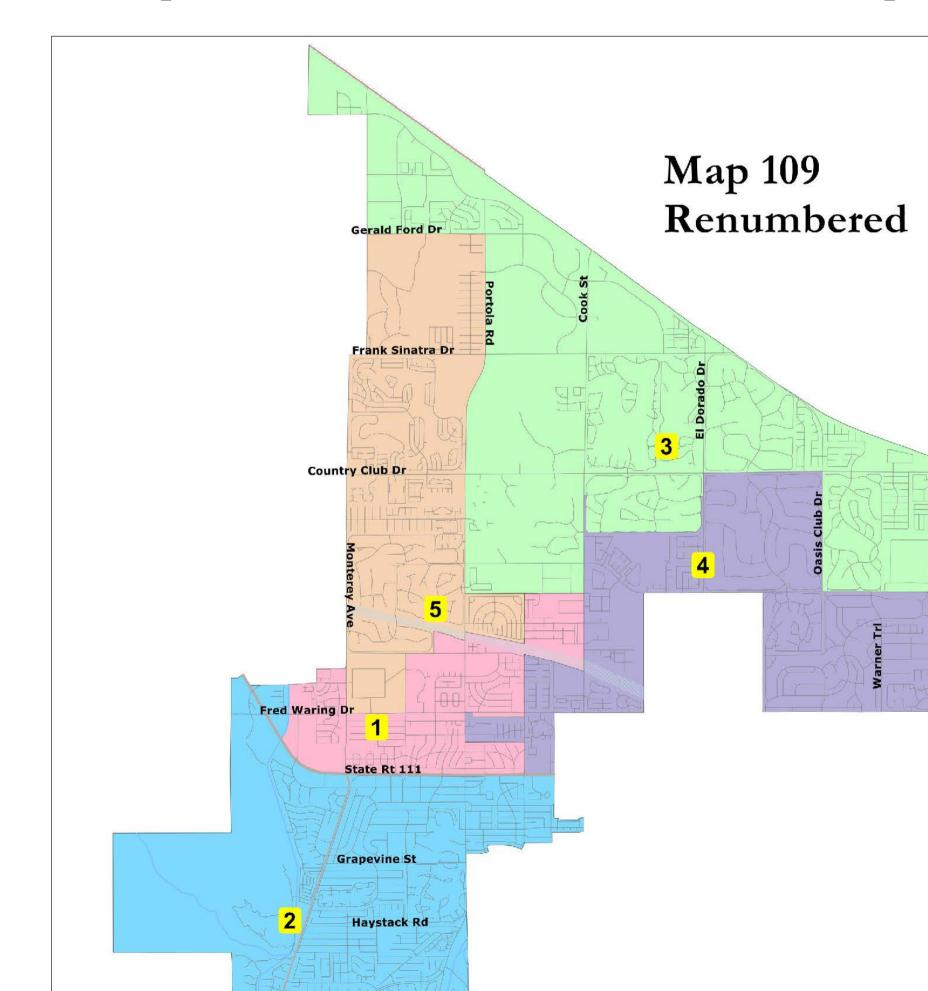
	Map 102b/103b		Map 104		Map 105		Map 109	
	Units	Population	Units	Population	Units	Population	Units	Population
District 5	4,200	8,904	4,200	8,904	2,457	5,209	1,488	3,155
District 4	69	146	69	146	69	146	3,130	6,635
District 3	418	886	418	886	2,161	4,581	69	146

- criteria have been met.
- possibly changing their election cycle.

• The City Council may consider future population growth when selecting a final map, provided that federal and state

• By balancing future population growth in the northern area there may be fewer boundary adjustments following the 2030 Census. The desired outcome is to reduce the number of voters being shifted from one district to another and

Focus Map 109 Renumbered - Sequence of Elections



Proposed Election Sequence: 2024: Districts 1, 2, and 3 2026: Districts 4 and 5

Public Participation

- Provide input at an upcoming community workshops or public hearing.
 - Spanish and ASL Interpreters will be available at all workshops.
 - Spanish and ASL Interpreters available upon request for public hearings.
- Submit written comments in-person or via email.
- Subscribe for email updates about upcoming meetings.
- Request a presentation at a civic or community group meeting.



City of Palm Desert Attn: Anthony Mejia, City Clerk 73-510 Fred Waring Drive Palm Desert, CA 92260 cityclerk@palmdesert.gov (760) 346 - 0611

Feedback at Community Workshops #2 & #3

Public Comments Conveyed:

- Disappointment that the City Council did not select more than one focus map.
- Felt the City Council's decision was based on the demographer's response that she could not find a solution to Map 102 that does not result in a split HOA or gated community.
- The City Council should bring forward "Map 102c" as an additional focus map.
- Map 109 splits the following communities of interest in two districts:
 - Residents north of Country Club with shared issues related to development growth, traffic, wind, and blow sand.
 - Students and taxpayers north of Frank Sinatra are within the Palm Spring USD.
 - Residents north of Country Club are a younger demographic with shared interests.
- The two northern districts extend too far south and this dilutes northern residents' vote.
- Northern and southern areas differ greatly, and historically more City funds are expended in the south.

Feedback at Community Workshops #2 & #3

Public Comments Conveyed:

- Map 109 attempts to address future population growth in an effort to reduce the number of changes to the district boundaries following the 2023 Census.
- Map 109 bridges the northern and mid-city areas; hopefully mitigating damage done by the fractionalizing of the City via redistricting.
- Map 109 does an adequate job of addressing future population growth.

Upcoming Meetings & Important Dates

January 11, 2024, at 4:30 p.m., Public Hearing #5

- Request the City Council adopt a final map
- Introduce an ordinance enacting five single member districts

(Location: Council Chamber and via Zoom)

For the full schedule, visit: https://redistrictpd.org/



DISCUSSION

- Are there any modifications that should be made to Focus Map 109?
- Is the proposed sequence of elections as proposed in "Focus Map 109 Renumbered" acceptable?

For questions or to schedule a presentation for your community group, please contact:

Anthony Mejia, City Clerk cityclerk@palmdesert.gov (760) 346 - 0611

https://redistrictpd.org/